

### **TEACHER GUIDE**

Episode 3: Drone Warrior

**YEAR 7-10** 

This resource has been developed by:









### **Overview**

The Farmer Time | Experts In The Field three part series - *Exploring Drones In Agriculture* provides an excellent opportunity for students and teachers to engage with four experts and how they use emerging drone technology in agriculture.

Students will have the opportunity to engage with the experts focusing on the innovative ways drone technology in agriculture is used to improve efficiency, sustainability and precision farming practices.

The Farmer Time | Experts In The Field project focuses on developing students' knowledge and appreciation of Australian agricultural production and how drone technology is driving the agricultural industry into the 21st century.

The four *Experts In The Field* highlight the influences of current and emerging technologies on local environments, fostering responsible decision-making and judgment in adopting sustainable management practices.

### **Teaching Resource Options**

Farmer Time | Experts In The Field three part series - Exploring Drones In Agriculture.

- Episode 1 *Drones On Farms* with Pat McCutcheon (~12:00 mins)
- Episode 2 AgTech Drones with Ben & Brooke Watts (~14:00 mins)
- Episode 3 Drone Warrior with Chris Warrior (~11:00 mins)

The resources have been designed as a three-part series with each lesson approximately 50-60 mins in duration. Teachers can adapt the lessons to deliver the content that is suitable to their student's learning styles and needs. Student workbooks can be printed prior to lessons.

**Activities 1 & 2** Align with the Farmer Time | Experts In The Field videos. Suggested viewing options:

- Whole Class (WC): Classroom smartboard WC view together
- Individual (I): Student's view on personal devices and work independently

**Activities 3 & 4** Students will identify, discuss and evaluate the innovative ways agricultural technology has evolved to improve the efficiency and sustainability of regenerative farming practices, and how First Nations cultural knowledge is being used in decisions to care for country and place.









### Exploring Drones In Agriculture

### Teacher Guide

### NSW Science Years 7-10 Syllabus - Stage 4

### Earth & Space

### Content

**ES4** Science understanding influences the development of practices in areas of human activity such as industry, agriculture and marine and terrestrial resource management. (ACSHE121, ACSHE136)

### Students:

 research how Aboriginal and Torres Strait Islander peoples' knowledge is being used in decisions to care for country and place, eg terrestrial and aquatic resource management.

### Living World

### Content

**LW5** Science and technology contribute to finding solutions to conserving and managing sustainable ecosystems.

### Students:

• describe how scientific knowledge has influenced the development of practices in agriculture, eg. crop cultivation to improve yields and sustainability.

### NSW Science Years 7-10 Syllabus - Stage 5

### Living World

### Content

**LW2** Conserving and maintaining the quality and sustainability of the environment requires scientific understanding of interactions within, the cycling of matter and the flow of energy through ecosystems.

#### Students:

- assess ways that Aboriginal and Torres Strait Islander peoples' cultural practices and knowledge of the environment contribute to the conservation and management of sustainable ecosystems
- evaluate some examples in ecosystems, of strategies used to balance conserving, protecting and maintaining the quality and sustainability of the environment with human activities and needs.









### Exploring Drones In Agriculture

### Teacher Guide

### NSW Agricultural Technology Years 7-10 Syllabus - Core A

### Introduction to Agriculture

**AG5-2** <u>explains</u> the interactions within and between agricultural enterprises and systems.

Research a range of current and future employment opportunities in agriculture, for example:

- agricultural practices employing Aboriginal knowledge
- operating unmanned aerial vehicles (UAV)
- precision farming and Global Positioning System (GPS) technologies.

Identify the impact of a range of cultures, including those of Aboriginal and/or Torres Strait Islander peoples, on Australian agricultural production, for example: (ACTDEK040)

• Aboriginal land management

### NSW Agricultural Technology Years 7-10 Syllabus - Core A + B

### Plant Production 1 & 2

AG5-8 <u>evaluates</u> the impact of past and current agricultural practices on agricultural sustainability

### Animal Production 1

Explore the effect of European and Aboriginal agricultural practices on agricultural production and environmental sustainability, for example: (ACTDEK040)

crop rotation

Explore Aboriginal land management practices, for example: (ACTDEK040)

- social and cultural practices that contribute to land management eg kinship responsibilities to Country
- the use of Aboriginal knowledge as solutions

**AG5-9** <u>evaluates</u> management practices in terms of profitability, technology, sustainability, social issues and ethics

Evaluate the impact of current technologies on sustainability, for example: (ACTDEK041, ACTDEK044, ACTDEP051)

- precision farming
- Global Positioning System (GPS) technologies









## Exploring Drones In Agriculture Teacher Guide

NSW Agricultural Technology Years 7-10 Syllabus - Core B				
Agricultural	AG5-2 <u>explains</u> the interactions within and between agricultural enterprises and			
Systems and Management	systems			
	Content Identify opportunities provided by the agricultural sector, both as an employer and as a user of products			
Life Skills	AGLS-2 <u>investigates</u> environmental factors that affect plant and animal production			
	AGLS-7 identifies environmental effects of agricultural production			

Australian Curriculum: Science F-10 V9.0 - Year 7-8			
Science as a	Nature and development of science		
human endeavour	Explain how new evidence or different perspectives can lead to changes in scientific knowledge		
	AC9S7H01, AC9S8H03		
	Use and influence of science  Examine how proposed scientific responses to contemporary issues may impact on society and explore ethical, environmental, social and economic considerations  AC9S7H03, AC9S8H03		
	AC95/HU5, AC9581		

Australian Curriculum: Science F-10 V9.0 - Year 9-10				
Science as a human endeavour	Nature and development of science Investigate how advances in technologies enable advances in science, and how science has contributed to developments in technologies and engineering  AC9S9H02, AC9S10H02			
Science as a human endeavour	Use and influence of science Analyse the key factors that contribute to science knowledge and practices being adopted more broadly by society  AC9S9H03, AC9S10H03			









### Exploring Drones In Agriculture

### Teacher Guide

### Australian Curriculum: Design and Technologies F-10 V9.0 - Year 7-8

### Knowledge and understanding

### Technologies and society

Analyse how people in design and technologies occupations consider ethical and sustainability factors to design and produce products, services and environments

AC9TDE8K01

Analyse the impact of innovation and the development of technologies on designed solutions for global preferred futures

AC9TDE8K02

### Food and fibre production

Analyse how food and fibre are produced in managed environments and how these can become sustainable

AC9TDE8K04

### Australian Curriculum: Design and Technologies F-10 V9.0 - Year 9-10

### Knowledge and understanding

### Technologies and society

Analyse how people in design and technologies occupations consider ethical, security and sustainability factors to innovate and improve products, services and environments

AC9TDE10K01

Analyse the impact of innovation, enterprise and emerging technologies on designed solutions for global preferred futures

AC9TDE10K02

### Food and fibre production

Analyse and make judgements on the ethical, secure and sustainable production and marketing of food and fibre enterprises

AC9TDE10K04









### References

AgSkilled. (n.d.). Drones in Agriculture. https://www.agskilled.org.au/courses/drones-in-agriculture

AgSkilled. (2023, May 2). Farm mapping and data collection. https://www.agskilled.org.au/courses/farm-mapping-and-data-collection

Australian Curriculum, Assessment and Reporting Authority [ACARA]. (2023). *V9 Australian Curriculum*. https://v9.australiancurriculum.edu.au/

Civil Aviation Safety Authority. https://www.casa.gov.au/

Cool.org. (n.d.). *Regenerative Farming Education Resources*. https://cool.org/regenerative-farming-education-resources

Elsevier. (2023). *Photogrammetry - an overview*. Science Direct. https://www.sciencedirect.com/topics/agricultural-and-biological-sciences/photogrammetry

Johnson, G. (2023, October 5). *Kristy Stewart on Enabling The Next Generation of Leadership*. Sustainable Table. https://www.sustainabletable.org.au/journal/kristy-stewart-on-enabling-the-next-generation-of-leadership

Kiss The Ground. (2023). Free Resources. https://kisstheground.com/resources/

Map Gear. (2023). Why LiDAR should be part of your aerial surveying solution. https://www.mapgear.com.au/lidar-survey-solution/

Massey, C. (2020, January 1). *Call Of the Reed Warbler*. University of Queensland Press. https://www.uqp.com.au/blog/charles-massy-author-of-call-of-the-reed-warbler-on-australian-story

National Geographic. (2023). *GIS (Geographic Information System)*. National Geographic Education. https://education.nationalgeographic.org/resource/geographic-information-system-gis/

NESA. (2019). NSW Education Standards. https://educationstandards.nsw.edu.au/wps/portal/nesa/home

Northern Territory Government. (2018). *Vegetation Management in the Northern Territory*. https://nt.gov.au/\_\_data/assets/pdf\_file/0017/204209/vegetation-management-native-veg-buffers-corridors-english.pdf

NSW Department of Primary Industries. (2023, March 3). *Drones in agriculture*. Tocal College. https://www.tocal.nsw.edu.au/courses/short-courses/drones-in-ag









### Exploring Drones In Agriculture

### References

NSW Education Standards Authority. (2023). *Aviation (Remote Pilot)*. https://educationstandards.nsw.edu.au/wps/portal/nesa/11-12/stage-6-learning-areas/vet/2022-stage-6-vet-board-endorsed-courses/aviation-remote-pilot

Precision Agriculture. (2020). *Brochure Library*. https://precisionagriculture.com.au/library/brochure-library/

Primary Industries Education Foundation Australia. (2023). https://www.piefa.edu.au/

Regeneration International. (2015). Why Regenerative Agriculture? https://regenerationinternational.org/why-regenerative-agriculture/

Regenerators. (2022, February 14). The Regenerators. https://theregenerators.org/

Reid, R. (n.d.). What is Agroforestry? Agroforestry is Australia. https://agroforestry.net.au/#:~:text=What%20is%20Agroforestry%3F

She Maps. (2023a). *Beginner's Complete Guide to DroneBlocks STEM Curriculum*. https://shemaps.com/blog/complete-guide-droneblocks-stem-curriculum/

She Maps. (2023b). *Drones in Forestry: Explore High-tech Digital Systems & More.* https://shemaps.com/drones-in-forestry/

Sol, J. (2020, March 21). What is Regenerative Agriculture? [Video]. YouTube. https://www.youtube.com/watch?v=fSEtiixgRJI

Storm And Flood Industry Recovery Program. (n.d.). Primary Industries Education Foundation Australia. https://www.piefa.edu.au/sfirp

Tesfaye, E. (2023, June 10). *Cover Crops and No-till Aren't Just Good for Soil — They Also Make Farmers More Money, Study Says.* Regeneration International.

https://regeneration international.org/2023/10/06/cover-crops-and-no-till-arent-just-good-for-soil-they-also-make-farmers-more-money-study-says

Tocal College. (2019, November 1). https://www.tocal.nsw.edu.au/

Warrior, C. (2023, May 9). *Drone Workshops*. Wiru Drone Solutions. http://wirudronesolutions.com.au/blog.html









### **ATTRIBUTION, CREDIT & SHARING**



This resource was produced by Primary Industries Education Foundation Australia (PIEFA) in collaboration with **Chris Warrior**, **Wiru Drone Solutions**. Primary Industries Education Foundation Australia's resources support and facilitate effective teaching and learning about Australia's food and food industries. We are grateful for the support of our industry and member organisations for assisting in our research efforts and providing industry-specific information and imagery to benefit the development and accuracy of this educational resource.



While reasonable efforts have been made to ensure that the contents of this educational resource are factually correct, PIEFA does not accept responsibility for the accuracy or completeness of the contents and shall not be liable for any loss or damage that may be occasioned directly or indirectly from using, or reliance on, the contents of this educational resource.

Schools and users of this resource are responsible for generating their own risk assessments and for their own compliance, procedures and reporting related to the use of animals, equipment and other materials for educational purposes.




This work is licensed under Creative Commons BY-NC 4.0.

To view a copy of this license, visit: <a href="http://creativecommons.org/licenses/by-nc/4.0/">http://creativecommons.org/licenses/by-nc/4.0/</a>







### Exploring Drones In Agriculture





Drone technology can play a valuable role in supporting agroforestry practices in agriculture. In <u>Episode 3 - Drone Warrior</u>, we journey to Dookie, Victoria, and catch up with Chris to learn about the benefits of using drones to support sustainable land management techniques with First Nations peoples.

Student Name: Marks:		/40
Pre-video:	<b>Activity 1:</b> Identify & Match the Key Terms - Students familiarise themselves with key terms relating to drone technology and agroforestry and regenerative farming practices.	
During video:	Activity 2: Drone Warrior Top Ten - Q1-Q9 short answers, Q10 class discussion.  Episode 3 - Drone Warrior with Chris Warrior (~11:00mins)	/10
Post-video:	Activity 3: What is Regenerative Agriculture? - Students watch the short video and complete the three short activities.  Activity 4: Sustainable Table - Students read the article - Kristy Stewart on Enabling The Next Generation of Leadership. Identify the key points in each sub-topic, and paraphrase (in own words) the messages in the article.	/9 /12









### Exploring Drones In Agriculture

Activity 1: Prior to viewing the Farmer Time | Experts In The Field video, complete the following activity.

### Identify & Match The Key Terms

**Precision Agriculture** 

Mavic 3

**Biodiversity** 

**Regenerative Farming** 

**Photogrammetry** 

Tillage

Lidar

Agroforestry

**Geographic Information System (GIS)** 

**Li**ght **d**etection **a**nd **r**anging uses eye-safe laser beams to survey the environment accurately using 3D technology.

A computer system for capturing, storing, checking and displaying data related to positions on the Earth's surface. It can include information about the landscape, such as the location of streams, types of vegetation and types of soil.

A drone equipped with a Hasselblad camera to facilitate professional-level imagery that captures high-resolution aerial imagery of fields throughout the growing season.

The *integration of trees and shrubs* into farming landscapes for conservation and profit. The practice of producers using trees to improve the environmental, social and economic values of their land.

An agricultural method of soil preparation using mechanical agitation of various types, such as digging, deep ploughing, stirring and overturning.

A farming method that uses a number of enabling technologies to observe, understand and manage crops or livestock. The method also helps manage sustainability issues by optimising profitability, along with conserving the biodiversity of the landscape.

Biodiversity is the *variety of all life forms on earth* - the different plants, animals and micro-organisms and the ecosystems of which they are a part (Australian Government Department of Climate Change, Energy, the Environment and Water, 2022).

A three-dimensional *coordinate measuring technique* that uses two dimensional photographs to *create precise measurements* of three-dimensional objects and terrain features.

The *conservation and regenerative approach* to food and fibre production by increasing biodiversity, improving the water cycle and *focusing on topsoil regeneration*.









## Farmer Time | Experts In The Field Exploring Drones In Agriculture Drone Warrior Top Ten

Activity 2: View the Farmer Time | Experts In The Field video, and complete the following questions.

1.

Name the Aboriginal country Farmer Time| Experts In The Field was filmed on.



2.

What is the name of the award that Chris received?



**3**.

What is the name of Chris' drone company?



4.

Chris delivered a STEM drone workshop to which foundation?



**5**.

Follow on, Q4...
Which audience did
it cater to?



6.

What knowledge and skills is Chris teaching First Nations peoples with drones?

(3 dot-points)



**7.** 

What advice does Chris give for students interested in drone technology?



How can a drone help with sustainable practices using drone technology?



9.

What management strategies are First Nations people using to restore and create sustainable environments?



10.

Class discussion: See next page.









## Farmer Time | Experts In The Field Exploring Drones In Agriculture Drone Warrior Top Ten

Activity 2: Following the Farmer Time | Experts In The Field video, as a class discuss the following question.

10.

Make a judgment about
(evaluate/assess) the benefits of
combining First Nation's knowledge
and drone technology to improve
sustainability (in both managed
environments and natural
ecosystems). Provide examples from
the *Drone Warrior* video.

10a.

Our class recognises the value and significance of First Nations knowledge and that it is very important because...

10b.

Our class believes there is significant value in using drone technology as it...

10c.

There are many important benefits to production systems when technology is integrated with First Nations people's knowledge. These include:









## Farmer Time | Experts In The Field Exploring Drones In Agriculture What Is Regenerative Agriculture?

Activity 3: "What is Regenerative Agriculture?" Access the video link below. Complete the following QUESTION, then LABEL and DRAW the seven layers of the Food Forest.



1. What are the three types of regenerative farming?

2. Food Forest Label the 7 layers

3. Food Forest7 Layers - Diagram









## Farmer Time | Experts In The Field Exploring Drones In Agriculture Sustainable Table

Activity 4: Read the article - <u>Kristy Stewart on Enabling The Next Generation of Leadership</u>. Identify the key points in each sub-topic, and paraphrase (in your own words) the messages in the article.

Introduction:



Leaning into leadership:

Leading for the future:

## Farmer Time | Experts In The Field Exploring Drones In Agriculture PIEFA/SFIRP Resources

Teacher and student resources: Whole class (WC) or individual (I) additional learning resources.

### Farming a Sustainable Future | KinetiKit STEM Kit Worksheet









Healthy Living Soils | Years 7-10





## Farmer Time | Experts In The Field Exploring Drones In Agriculture Industry Resources

Teacher and student resources: Regenerative Farming (click the underlined titles for the links). Whole class (WC) or individual (I) additional learning resources.

### Regenerators

We are a community of people taking action to regenerate and heal our planet



**The Regeneration Movement** 




Rachel's Farm


### Primary & Secondary Resources



### **Senior Secondary**



**Tertiary** 



### **Charles Massey**

### Call of the Reed Warbler - Australian Story

For five generations, Charles Massy's family rode on the sheep's back and nearly destroyed their land in the process. When drought in the 80s and 90s almost sent him broke, the Cooma farmer switched to regenerative agriculture and watched his overgrazed land recover. In his mid-50s, Charles Massy started a PhD, visiting 80 top regenerative farmers to see what they were doing differently (University of Queensland Press, 2020).



### Farmer Time | Experts In The Field Exploring Drones In Agriculture Industry Resources

Teacher and student resources: Click on the images to find out more about Chris Warrior and Wiru Drone Solutions.



















## Farmer Time | Experts In The Field Exploring Drones In Agriculture Industry Resources

These resources further extend a student's knowledge and understanding with relevant information provided by external organisations.

### **Tocal College**

<u>Drones in agriculture</u> Tocal College

Field mapping and Data collection

### **She Maps**

**Drones In Forestry** 

Beginner's Complete
Guide to DroneBlocks
STEM Curriculum

### Agroforestry in Australia

Trees on farms for shelter, conservation & profit.

### **Map Gear**

Why LiDAR should be part of your aerial viewing solution

## Regeneration International

Why Regenerative Agriculture?

No-Till

## Precision Agriculture

Brochure Library

Kiss the Ground for regeneration

Free resources









## Exploring Drones In Agriculture Teacher Guide Answers:

### **Lesson Objective**

In *Episode 3 - Drone Warrior*, students will learn and gain an understanding about the benefits of using drone technology to view support First Nations sustainable land management technique.

Lesson Overview			
Pre-video:	Activity 1: Activity 1: Identify & Match the Key Terms - Students familiarise themselves with key terms relating to drone technology and agroforestry and regenerative farming practices.  (Students work independently or in pairs)	5-10 mins	9 marks (1 mark per correct answer)
During video: (~10 mins)	Activity 2: Drone Warrior Top Ten - Q1-Q9 short answers, Q10 class discussion  Episode 3 - Drone Warrior with Chris Warrior (~11:00 mins)	20-25 mins	10 marks
Post- video:	Activity 3: What is Regenerative Agriculture? - Students watch the short video and complete the three short activities.  Activity 4: Sustainable Table - Students read the article - Kristy Stewart on Enabling The Next Generation of Leadership. Identify the key points in each sub-topic, and paraphrase (in own words) the messages in the article.	15-20 mins	9 marks (3/3/3) 12 marks (4/4/4)
Further learning (optional)	Industry Resources:  These resources further extend a student's knowledge and understanding with relevant information provided by PIEFA/SFIRP and other external organisations.	N/A	









### **Exploring Drones In Agriculture**

Answers: Identify & Match The Key Terms

Activity 1: Prior to viewing the Farmer Time | Experts In The Field video, complete the following activity.

### Identify & Match The Key Terms

**Precision Agriculture** 

Mavic 3

**Biodiversity** 

**Regenerative Farming** 

**Photogrammetry** 

Tillage

Lidar

**Agroforestry** 

**Geographic Information System (GIS)** 

Lidar

**Li**ght **d**etection **a**nd **r**anging uses eye-safe laser beams to survey the environment accurately using 3D technology  $\cdot$ 

Geographic Information
System (GIS)

A computer system for capturing, storing, checking, and displaying data related to positions on Earth's surface. It can include information about the landscape, such as the location of streams, different kinds of vegetation, and different kinds of soil.

Mavic 3

A drone equipped with a Hasselblad camera to facilitate professional -level imagery, that capture high-resolution aerial imagery of fields throughout the growing season.

**Agroforestry** 

The integration of trees and shrubs into farming landscapes for conservation and profit. It's all about farmers using trees to improve the environmental, social and economic values of their land.

Tillage

An agricultural method of soil preparation, using mechanical agitation of various types, such as digging, deep ploughing, stirring and overturning.

**Precision Agriculture** 

A farming method that uses a number of enabling technologies to observe, understand and manage crops or livestock. The method also helps manage sustainability issues by optimising profitability, along with conserving the biodiversity of the landscape.

**Biodiversity** 

Biodiversity is the variety of all life forms on earth - the different plants, animals and micro-organisms and the ecosystems of which they are a part (Australian Government Department of Climate Change, Energy, the Environment and Water, 2022).

**Photogrammetry** 

A three-dimensional coordinate measuring technique that uses two dimensional photographs to create precise measurements of three-dimensional objects and terrain features.

**Regenerative Farming** 

The conservation and regenerative approach to food and fibre production by increasing biodiversity, improving the water cycle and focusing on topsoil regeneration.









### **Exploring Drones In Agriculture**

### **Answers - Drone Warrior Top Ten**

### Activity 2: Fill in your answers

1.

Dookie, Yorta Yorta Country 2.

AAUS Industry Champion
DIVERSITY AND INCLUSION
Winner 2023

**3.** 

**WIRU Drone Solutions** 

4.

The Adelaide Crows Foundation, Adelaide SA

5.

Indigenous females

6.

- Land management
- Managing and preserving cultural heritage sites
- Photogrammetry skills 2D to 3D imagery

**7**.

 Drone workshop involvement 8.

- Capturing data through photogrammetry
- Map land cultural sites and farms
- Capturing accurate data, analyse data to manage land
- Preservation of invasive species

9

- Creating ecosystems and new habitats
- Using drone technology and photogrammetry data
- Replanting flora in certain areas, to provide protection for fauna
- Management of feral animals

10.

Suggested answers: See following pages

- 10a
- 10b
- 10c









### **Answers - Drone Warrior Top Ten**

Activity 2: Following the Farmer Time | Experts In The Field video, as a class discuss the following question.

Make a judgment about (evaluate/assess) the benefits of combining First Nation's knowledge and drone technology to improve sustainability (in both managed environments and natural ecosystems). Provide examples from the Drone Warrior video.

### SUGGESTED ANSWERS:

### 10a.

- It provides insight into the concept of 'country' and the intricate balance within an ecosystem.
- It plays a pivotal role in educating people about the value, management and preservation of culturally significant areas that are near production areas. This fosters a sense of appreciation for these areas and emphasises their sustainable use and preservation.
- It provides an understanding of the balance between the ecosystem and the impacts of pest and disease in the specific area. This insight is vital for implementing effective strategies to mitigate the adverse effects of these factors and maintain the ecological health of the region.
- It delivers a deep understanding of how the environment can positively work in balance with productive agricultural systems over long periods of time

### 10b.

- Provides valuable quantitative data regarding the productivity and characteristics of an area. This datadriven approach enhances the understanding of the landscape and aids in making informed decisions.
- Can provide extensive imaging that not only educates but also guides management decisions about an area. This contributes significantly to informed and strategic planning, ensuring effective resource utilisation.
- Has the capability to produce before and after images to assess the value and impact of management strategies. This visual documentation allows for a comprehensive evaluation of the effectiveness of implemented measures, aiding in refining and optimising future approaches.
- It allows efficient data to be collected and viewed by a large group. This aspect promotes collaboration and ensures that data is accessible to a broad spectrum of stakeholders, fostering transparency and collective decision-making.
- It can allow for extensive and diverse data to be collected, mapped and analysed to ensure collective decision-making.









### **Answers - Drone Warrior Top Ten**

Activity 2: Following the Farmer Time | Experts In The Field video, as a class discuss the following question.

Make a judgment about (evaluate/assess) the benefits of combining First Nation's knowledge and drone technology to improve sustainability (in both managed environments and natural ecosystems). Provide examples from the Drone Warrior video.

### **SUGGESTED ANSWERS:**

### 10c.

- Combining management strategies such as drone technology and First Nation people's knowledge can improve the ability to manage and control invasive species.
- Using imagery and data to develop informed decisions about the management of native vegetation, preserving culturally significant areas within agricultural productive areas.
- Using data and imagery to facilitate a balance between the economic sustainability of an area and the social and environmental considerations.
- Provides employment opportunities for people with skills and knowledge in traditional land management and drone technology skills to educate and consult with other stakeholders in agriculture.
- Utilising advantageous management strategies from the past and combining them with new innovations and technologies allows for the development of improved strategies to meet present challenges.









### Answers - What is Regenerative Farming?

Activity 3: "What is Regenerative Agriculture?" Access the video link below. Complete the following QUESTION, then LABEL and DRAW the seven layers of the Food Forest.



### What are the three types of regenerative farming?

- No-Till Farming
- Regenerative Grazing
- Agro-Forestry

Food Forest 7 Layers

# Food Forests Consist of 7 Layers Vine High Tree Low Tree Shrub Herb Ground Cover Root

Food Forest 7 Layers - Diagram











Answers: Sustainable Table

Activity 4: Read the article - <u>Kristy Stewart on Enabling The Next Generation of Leadership</u>. Identify the key points in each sub-topic, and paraphrase (in your own words) the messages in the article.

### Introduction:

- Kristy Stewart lives with her family at Yan Yan Gurt West Farm, South-East Australia.
- Approximately 1300 breeding ewes, the farm produces between 1500-1800 prime lambs per year.
- Landscape is a combination of vegetation and wildlife corridors designed to integrate livestock and land.
- Trees complement prime lamb production by providing shade, shelter, integrated pest management, wildlife habitat and countless subtle services that support the wider ecology.
- Over the last 30 years, they've used agroforestry to take the landscape from 3% to 18% woody vegetation. Their farm is carbon neutral.



- The 575-acre Yan Yan Gurt West farm is an active example of what a diverse and resilient community of land managers can accomplish.
- Kristy has committed to continue stewarding the land with her family into the future.

### **Leaning into Leadership:**

- Kristy attributes her experiences connecting and learning from First Nations people on Country as pivotal to her journey of regeneration.
- She was exposed to immersive models of leadership that prioritise Country, community and culture.
- Included relational ways of thinking, teaching and leading that embrace a greater collaborative approach and facilitating spaces where a diverse range of opinions were encouraged.
- Kristy spoke of a profound admiration of First Nations people's cultures and healing processes.
- The interwoven aspect of self and land in many First Nations cultures is a way of being that Western culture struggles to understand.
- Acknowledging that there are a diversity of ways to engage the wisdom and knowledge from those in the industry.
- Kristy believes we need more women and First Nations people in our conversations and the regeneration space if we are going to in order to heal our communities and societal disconnections to nature.

### Leading for the future:

- Kristy is an example of the emerging generation of stewards that can see the evolving demands of our future leadership.
- Kristy openly admits that her knowledge and perspective of what it means to be in connection with Country, community and industry is constantly shifting.
- This emergent approach is a reflection of exactly what regeneration is and the qualities we need in the future of our leadership in agriculture.
- We need leaders who can ensure that curiosity and openness sit at the heart of our conversations at every dinner table across Australia.







